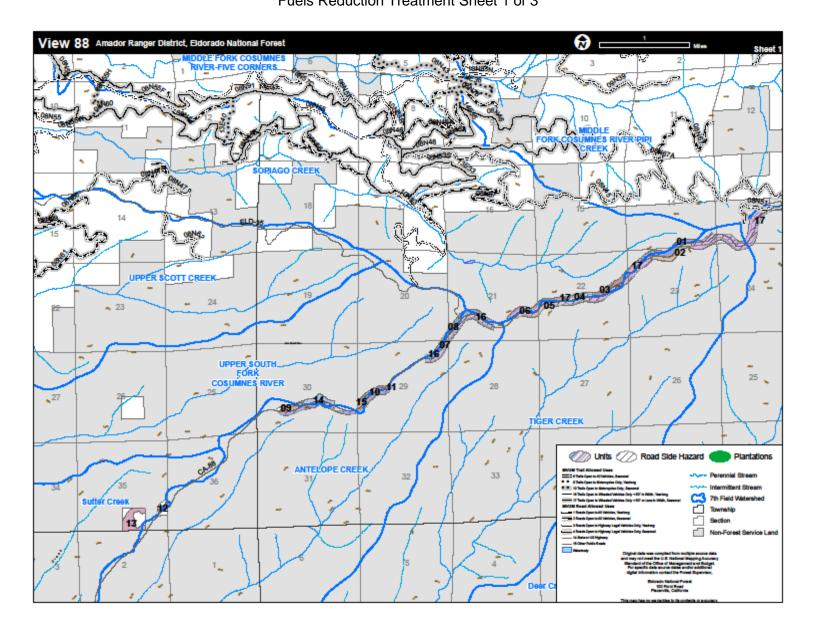
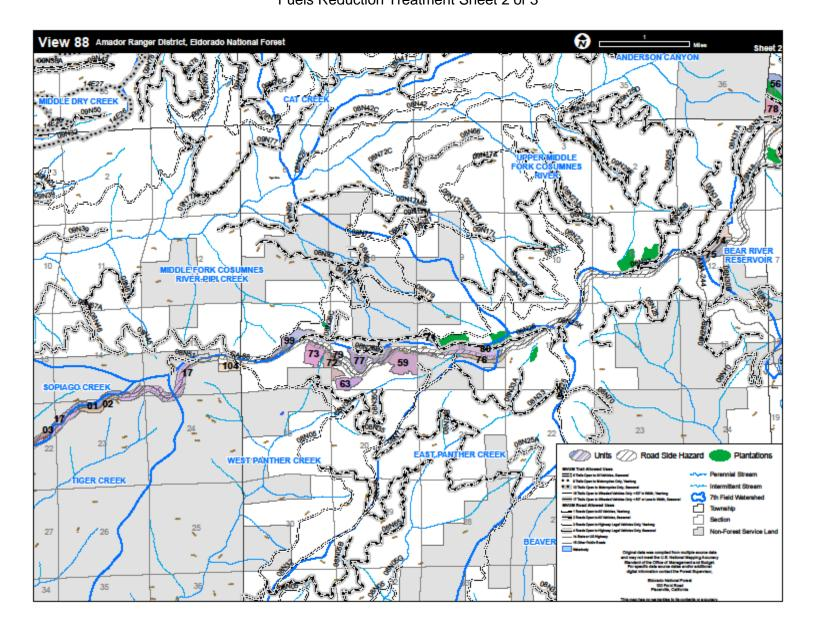
SNC 1214: View 88 Fuels Reduction and Forest Health Project Location Map

Fuels Reduction Treatment Sheet 1 of 3



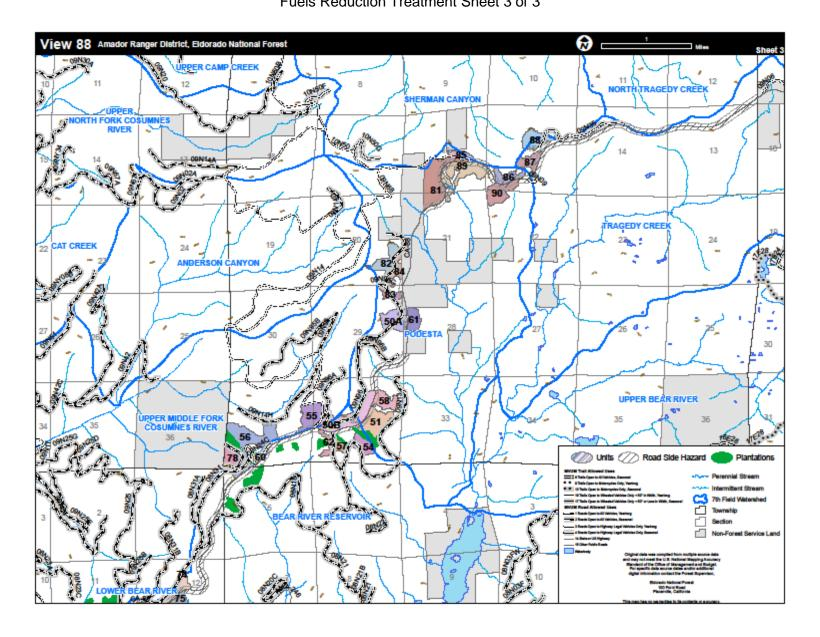
SNC 1214: View 88 Fuels Reduction and Forest Health Project Location Map

Fuels Reduction Treatment Sheet 2 of 3



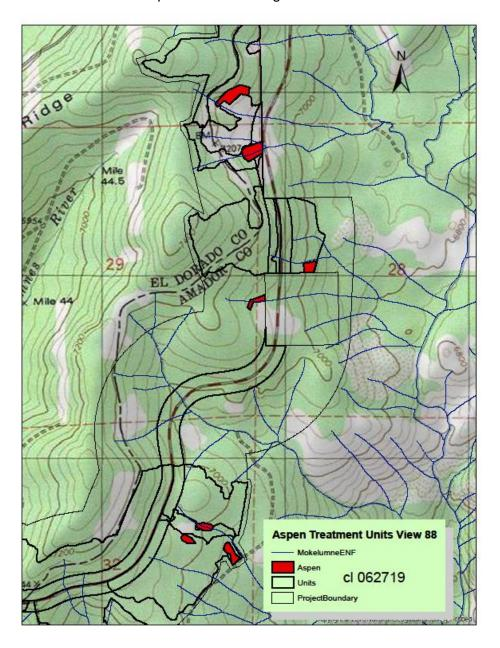
SNC 1214: View 88 Fuels Reduction and Forest Health Project Location Map

Fuels Reduction Treatment Sheet 3 of 3



SNC 1214: View 88 Fuels Reduction and Forest Health Project Location Map

Aspen Stand Fencing Sheet 1 of 1



SNC 1214: View 88 Fuels Reduction and Forest Health Project Site Photos



Figure 1. Heavy surface fuel loading typical of the project area.



Figure 2. Heavy surface fuel loading typical of the project area.



Figure 3. Example of fuels reduction hand treatment to be performed within project area.